





# **Global Flood Partnership**

### Global tools and services for managing flood risk and emergencies






# State of global flood information

#### Forecasting

Feasibility demonstrated



#### **Observation**

- Daily high resolution data
- Near real-time flood extent



el-3 artist impression

ESA - C. Vijoux, 2006

#### Risk

 Global data to local risk demonstrated

1 July 2014



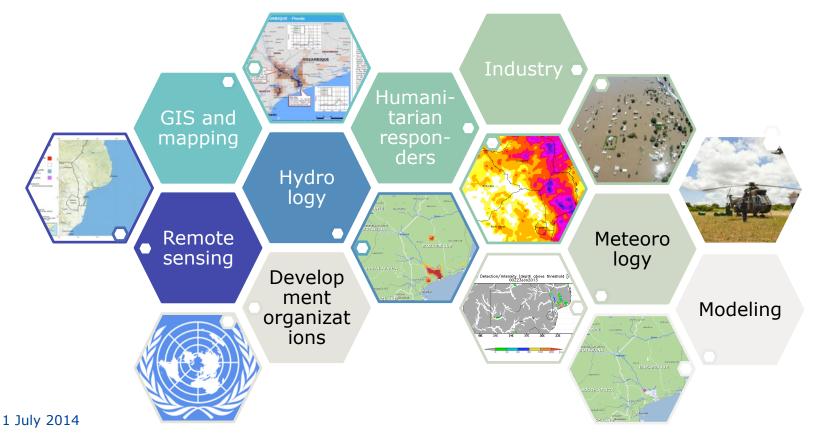
#### Issues

- Multi-disciplinary
  - Terminology
- Many actors
  - Overlap, lack of awareness
- Application
  - Translation of information for civil protection community
- Demonstration to Service
  - Fitness for use
  - Sustainability
  - Adoption by global organisations





## Bridging gap between science and operations – a multidisciplinary challenge





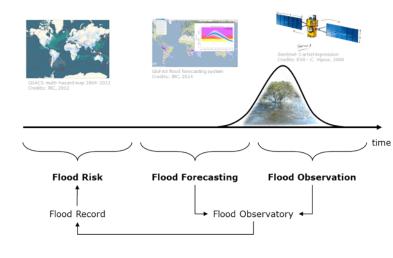
# **Objective of a Global Flood Partnership**

<u>Development</u> of global flood <u>observational</u> and <u>modelling</u> <u>infrastructure</u>,

leveraging on existing initiatives, for

better predicting and managing

flood <u>disaster impacts</u> and <u>flood risk</u>





 $(1 \vdash P)$ 

global flood partnership





\* \* \* European Commission

## **Partners**

#### Organisations that participated to Working Group meetings

Athena Global California Institute of Technology (JPL) Cemaden (Brazil) Centre De Recherche Public-Gabriel Lippmann CH2MHILL Christian Aid Cima Research Foundation Dartmouth Flood Observatory and University of Colorado at Boulder Deltares (Netherlands) ESSIC, University of Maryland European Centre for Medium-Range Weather Forecasts (ECMWF) European Commission Humanitarian Aid and Civil Protection (ECHO) European Commission Joint Research Centre FM Global European Space Agency (ESA) Georgia Institute of Technology Guy Carpenter & Company GmbH Heriot-Watt University HR Wallingford Hydro-Logic Services LLP **HKV** Consultants **ICF** International IH Cantabria **iMMAP** Imperial College London Institute for Environmental Studies, VU University Amsterdam, Netherlands International Federation of Red Cross and Red Crescent Societies (IFRC)

Information Technology for Humanitarian Assistance, Cooperation and Action (Ithaca) Institute of Remote Sensing and Digital Earth, Chinese Academy of Sciences International Center for Water Hazard and Risk Management (ICHARM) International Water Management Institute (IWMI) Lake Chad Basin Commission Louahborouah University Meteorological Connections, LLC Ministry of planning and development - Regional Water Administration NASA Goddard Space Flight Center (GSFC) NASA GSFC, Science Systems and Applications, Inc. NASA Headquarters NASA Jet Propulsion Laboratory (JPL) NASA Marshall Space Flight Center (MSFC) National Center for Atmospheric Research (NCAR) National Centre for Atmospheric Sciences Nigerian National Emergency Management Agency NOAA/NCEP/CPC (National Centre for Environmental Prediction) NOAA/NESDIS (National Environmental Satellite, Data, and Information Service) NOAA/NWS/OHD (National Weather Service) Pacific Disaster Center Pacific Northwest National Lab Pakistan Meteorological Department Practical Action UK Princeton University Riverside SFRVIR São Paulo State University (UNESP)

Swedish Meteorological and Hydrological Institute Swiss Re UN Office for the Coordination of Humanitarian Affairs UCAD-Dakar-Senegal UK Flood Forecasting Centre UK Met Office **UNESCO-IHE** UNITAR\UNOSAT University of Bristol University of Bristol - Willis Research Network University Corporation for Atmospheric Research (UCAR) University of Connecticut University of Kansas University of Exeter University of Maryland, Earth System Science Interdisciplinary Center University of Oklahoma University of Washington University of Massachusetts/World Bank University of Reading USAID/OFDA U.S. Army Engineer Research and Development Center, Coastal and Hydraulics Laboratory USGS Earth Resources Observation and Science Vienna University of Technology, Department of Geodesy and Geoinformation Walker Institute Water Resource Associates LLP World Bank World Bank GFDRR World Meteorological Organization





# **Coordination structure: pilot 2014**

#### Co-chairs: Overall Coordination

JRC, Dartmouth Flood Observatory (DFO, University of Colorado)

#### **Pillar coordinators**

- Global Flood Service and Toolbox Pillar
  - JRC, Deltares,
  - University of Kansas, ECMWF and World Bank GFDRR
- Global Flood Observatory Pillar
  - DFO, JRC
- Global Flood Record Pillar
  - CIMA, Italy (support of UNISDR), DFO
- User Guidance Pillar:
  - JRC, with support of WMO

Deltares Enabling Delta Life





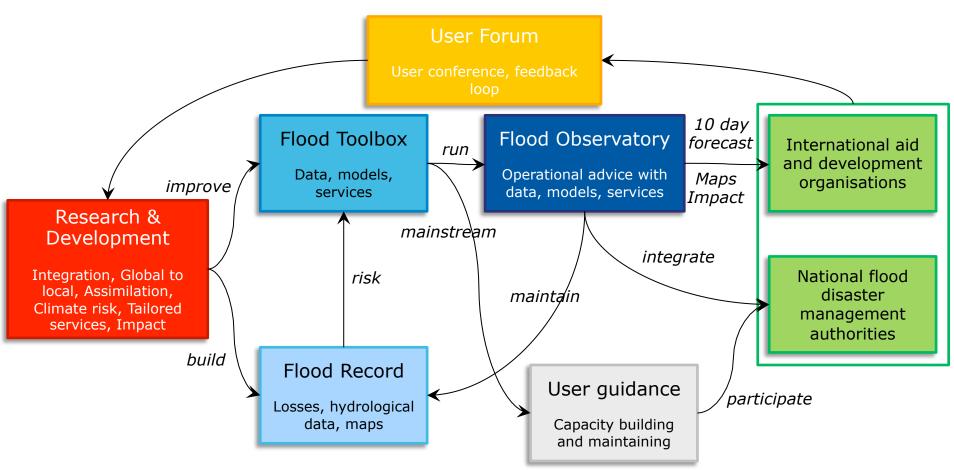








## **Global Flood Partnership**





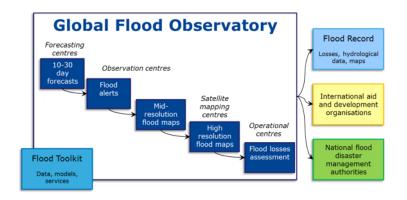




## **Observatory**

#### Pre-operational flood alerts

- In GDACS context
- International organisations
- 31 volunteering partners





The Global Flood Partnership is a cooperation framework between scientific organisations and flood disaster managers workdwide to develop flood observational and modelling infrastructure, leveraging on existing initiatives for better predicting and managing flood disaster impacts and flood risk globally. GFP is hosted as an Expert Working Group by GDACS.



Cookies | Tom De Groeve | Logou

DACS SCIENCE PORTAL

Science Portal Models Analyses Expert working groups Administration GDACS Beta RSS Events Missions

#### Global Flood Observatory

Welcome to the prototype of the Global Flood Observatory. As agreed in the kick-off meeting of the Global Flood Partnership, participating organisations will pool expert flood monitoring and forecasting resources into a collective, collaborative platform to provide near real-lime flood information. The system aims at expanding the current methodology of the Dartmouth Flood Observatory, maintaining the same procedures and quality assumace, but sharing the work over interested agencies. The observatory provides for each flood a unique identifier, a detailed location including polygon, context information and impact information.

GFO participants must log in to access the editor interface. Please contact gfp-observatory@googlegroups.com for more information.

Development phase: May-June 2014 Training and prototype phase: July-August 2014 Operational phase: starting in fall 2014 DRAFT - DRAFT - FOR DEMO - DRAFT - DRAFT



GFO data is open. It can be downloaded in various formats. Currently, the following formats are supported, but more are coming

Download KML Download CSV



This page is public (except for this section which is visible only to editors) and the floods shown are only the published ones.

Edit Flood on EDITORS page

In order to view drafts please click 'Add/Edit button on the right and you will be redirected to the editors restricted page having view of all contents and publications status.



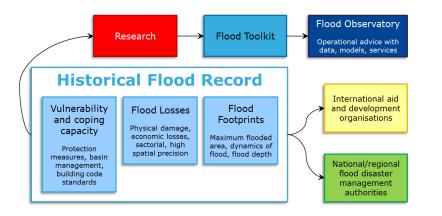


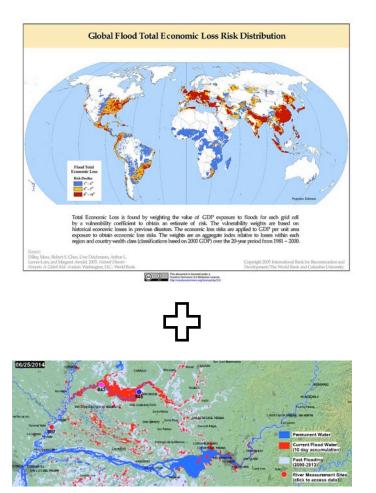
#### \* \* \* European Commission

# **Global Flood Record**

#### Record flood extent and losses

- For risk modelling
- Historical databases







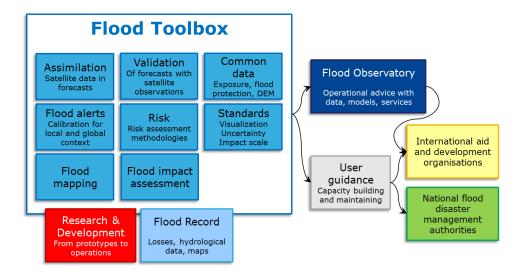


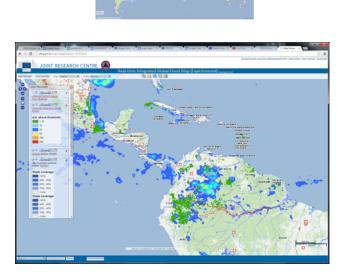
GFP

European Commission

## **Toolbox and Services**

#### Catalogue of tools and services



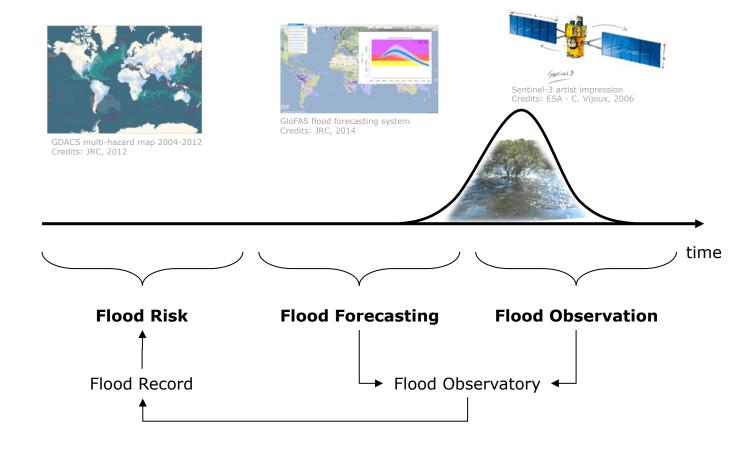


Rainfall (Instantaneous) [mm/h] 00Z02Apr2013





## **GFP** in the flood cycle





# **Conclusion: added value of GFP**

- **Operational** flood impact warnings
  - Tailored information for international response organisations
- Collection of tools, services and data for global flood observation and modelling
  - Setting research priorities? Defining standards? Benchmarking? Ensembles?
- Coordinated approach to interact with users
  - Advocacy and Feedback; Building Ownership
  - Comparative training material? Pilot countries?









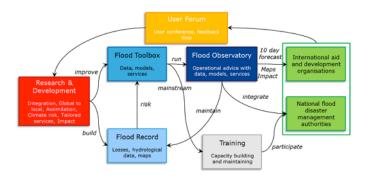




## Participate: sign up for mailing lists at

## http://portal.gdacs.org/Global-Flood-Partnership

### Contacts: tom.de-groeve@jrc.ec.europa.eu Robert.Brakenridge@Colorado.edu



1 July 2014





European Commission





## **Core components**

